## **Greater Los Angeles County IRWM Plan Update**

December 7, 2011



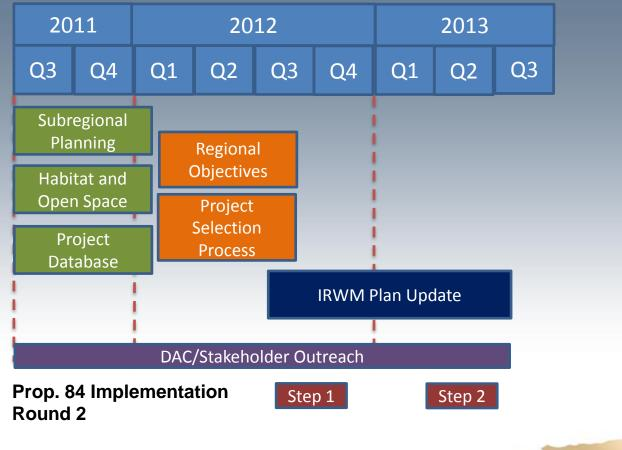
Innovative Solutions for Water and the Environment

## **Plan Update Objectives**

- Update IRWM Plan to meet new DWR standards
- Improve regional objectives and relation to sub-regions
- Improve project evaluation and monitoring process
- Further foster collaboration and integration
- Engage new stakeholders
- Improve positioning for funding



## **Greater Los Angeles IRWM Plan Update Sequence of Activities**





## **Subregional Planning**

#### **Work Completed to Date:**

- Analysis of supply, quality and other information
- Developed subregional objectives in initial draft form

### Next Steps:

- Finalize draft subregional objectives
- Complete draft subregional plans for steering committee review

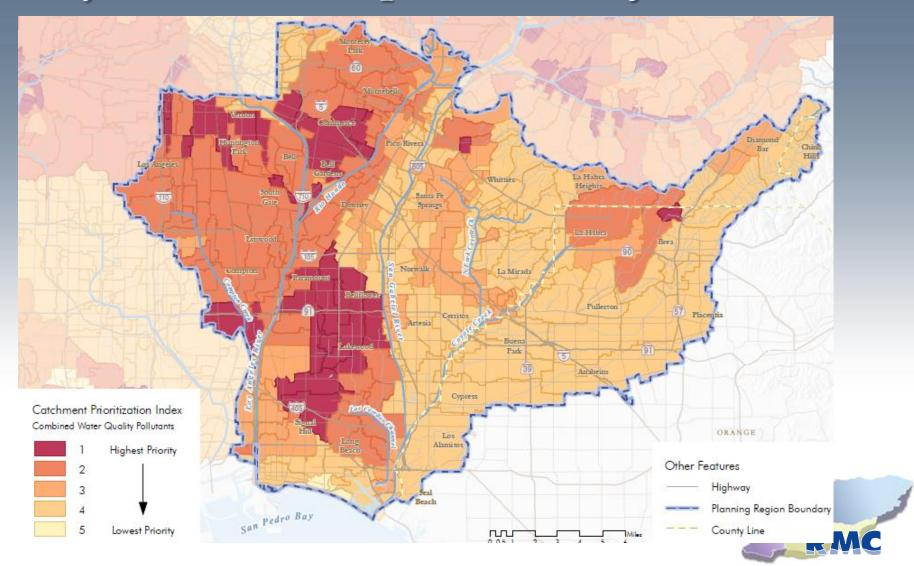


## Subregional Water Supply Objectives -EXAMPLE

Current Regional Targets	New Subregional Targets (by 2035)
Create additional 800 KAF through new supplies and conservation	Water Use Efficiency/Conservation: • Conserve 24,000 AFY of water through water use efficiency/conservation measures.
130,000 RW 110% more than current (2006)	<ul> <li>Groundwater:</li> <li>Create the additional ability to pump 5,000 AFY using a combination of treatment, recharge, and storage access.</li> <li>Recycled Water:</li> <li>Increase indirect potable reuse of recycled water by 11,000 AFY.</li> <li>Increase non-potable reuse of recycled water by 6,000 AFY.</li> <li>Ocean Desalinated Water:</li> <li>Increase ocean desalination by 0 AFY.</li> </ul>
	<ul> <li>Stormwater:</li> <li>Increase stormwater infiltration by 1,000 AFY.</li> <li>Capture and use 1,000 AFY of runoff currently lost to ocean.</li> </ul>

**2006 Regional Goal:** Optimize local water resources to reduce the Region's reliance on imported water

## Subregional Runoff Water Quality Objectives – Example of Priority Areas



# Habitat, Open Space and Recreation Planning

## **Work Completed to Date:**

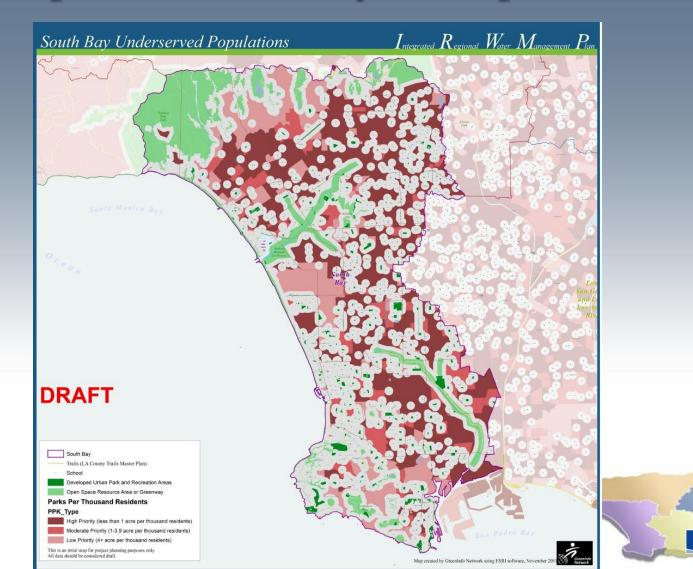
- Initial mapping of HOSPR needs/opportunities
- Developed initial objectives

### Next Steps:

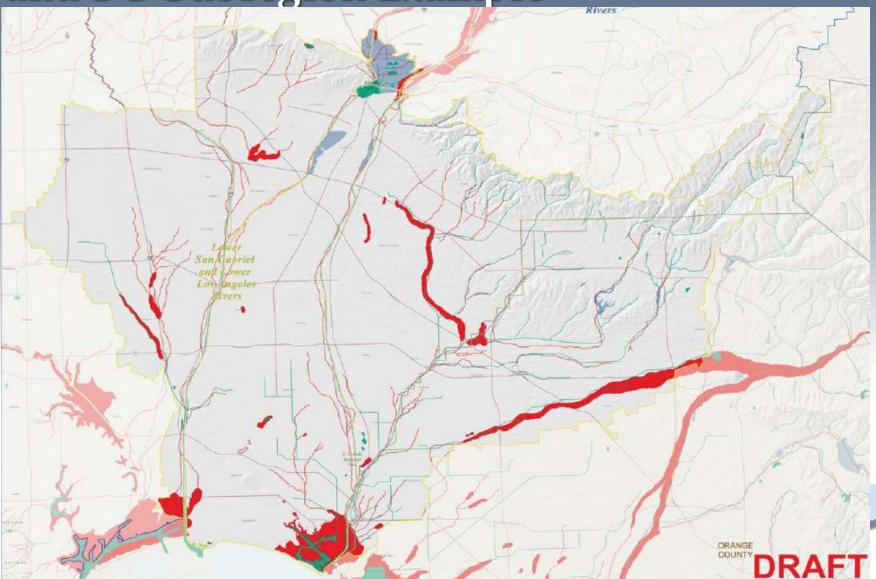
- Integrating with water supply and water quality analysis
- Preparing Draft Report



## Areas Underserved by Recreation and Open Space – South Bay Example



## Historic and Existing Wetlands – Lower LA and SG Subregion Example



## **Project Database**

#### **Work Completed to Date:**

- Developed beta version
- Input from a database "users" group

#### Next Steps:

- Incorporate comments; address programming and content issues
- Develop procedures for porting projects from existing database
- Launch beginning of January 2012



**Greater Los Angeles County Region** myProject Intergrated Regional Water Management Plan Project networking for a better environment Logged in as: < dy 40 user@rmcwater.com Funding Opportunities + 🚯 Мар 1 83  $\mathbf{n}$ Satellite Hybrid 5 mi  $\uparrow$ Map Dashboard  $\leftarrow \rightarrow$ 107 ۰ Angeles  $\mathbf{V}$ National Forest San Fernando y <mark>+</mark> ark –



Projects



**Create Report** 

Project Title ‡	Project Organization †	Status
5 Freeway Drainage Detention	Arleta Neighborhood Council	0
Alhambra - Monterey Park Pipeline	Cities of Alhambra, Monterey Park and San Gabriel County W.D.	ø
(Venice) Grand Canal Restoration	City of LA	0
L.A. River Greenway Phase II	City of Los Angeles	0
7th Street River Park	City of Los Angeles, Bureau of Engineering	0

Announcements	<b></b>

210

5

405

Sepurveda Basin Recreation Area

101

La Crescenta-Montrose

Altadena

Pasadena

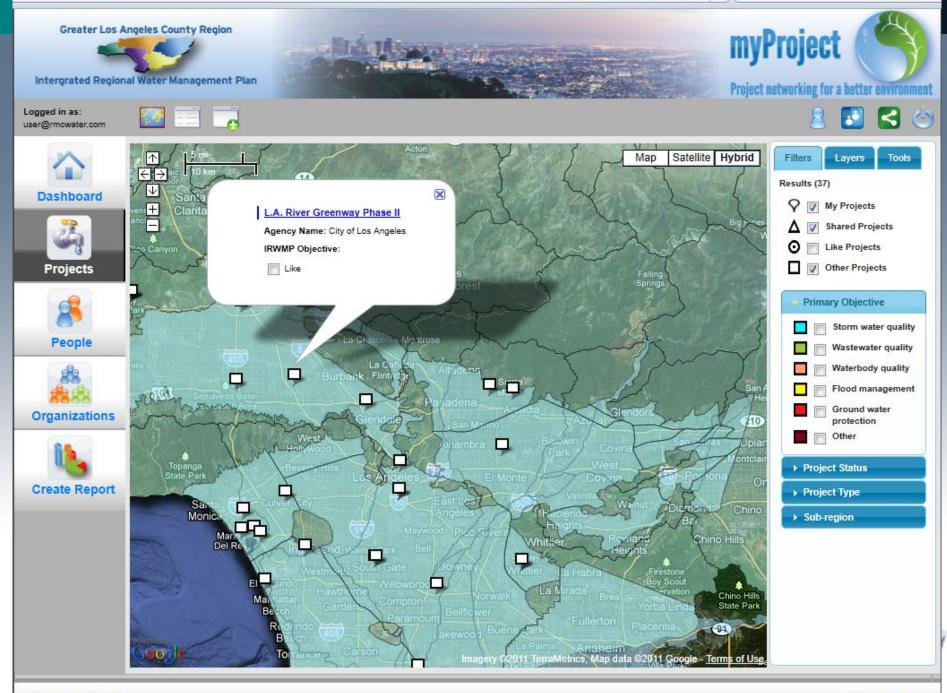
Si

Ma

La Cañada Burbank Flintridge

Glendale Imagery ©2011 TerraMetrics, Map data ©2011 Google Terris of Use







#### Greater Los Angeles County Region



#### Intergrated Regional Water Management Plan

Summary	Þ
Details	Þ
Attachments	Þ
Notepad	Þ
Benefits	Þ



City of Los Angeles

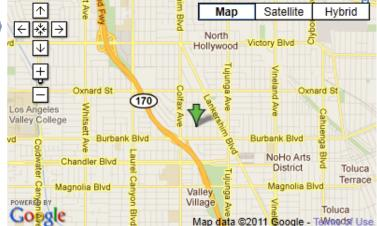
#### Description:

This project has Prop K funding to extend existing Riverfront bike/pedestrian path in three stretches on south and north sides of the River: 1) Whitsett to Coldwater on the south side of the River. 2) Kester to Sepulveda on the south side of the River. 3) Van Nuys to Cedros on the north side of the River. Current schematic design includes a series of habitat landscapes that will use runoff from new paved River paths, and infiltrate. In addition, the design proposes a sub-surface layer below the path to facilitate infiltration with an overflow release into the LA River. Additional funding is needed. Water quality will be improved with vegetated swales adjacent to the bike paths. There will be curb cuts to provide stormwater interception and dispersal where possible for an estimated 25 acres of drainage area.

Benefits:

Partner(s):

Total Cost:



myProject

Project networking for a better environment

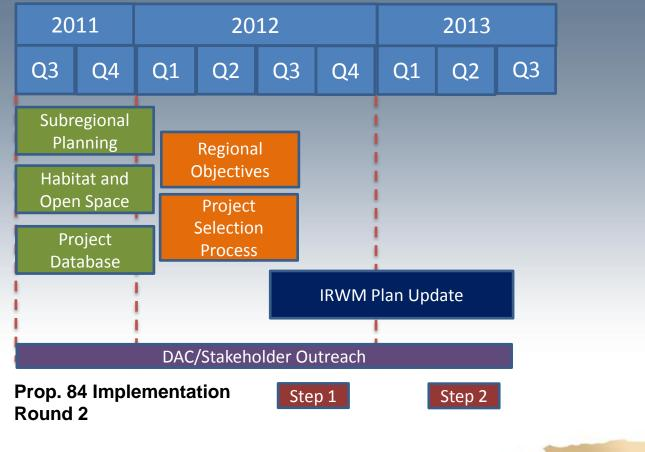
Like

Last Update: Monday Nov 21, 2011



Powered by: RMC

## **Plan Update Sequence of Activities**





## **Regional Objectives, Project Selection Process**

## **Work Completed to Date:**

- November meetings of water supply, water quality/flood, and habitat/open space working groups
- Reviewed subregional topics/issues

### Next steps:

- Begin develop regional roll ups
- Feedback to subregional plans and objectives
- Begin developing project review process




## **Ongoing Efforts to Integrate Statewide IRWM Program Topics**

- IRWM Process Improvement Workshops
- Climate Change
- Integrating with Statewide Flood Planning
- California Water Plan Update
- Round 2 Prop. 84 Implementation Grant



## **Plan Update Sequence of Activities**





## **Greater Los Angeles County IRWM Plan Update**

December 7, 2011



Innovative Solutions for Water and the Environment